Takeshi Ito, Noer Fauzi Rachman, Laksmi Adriani Savitri

# Naturalizing Land Dispossession:

A Policy Discourse Analysis of the Merauke Integrated Food and Energy Estate (MIFEE), Papua, Indonesia



# Merauke Integrated Food & Energy Estate (MIFEE)

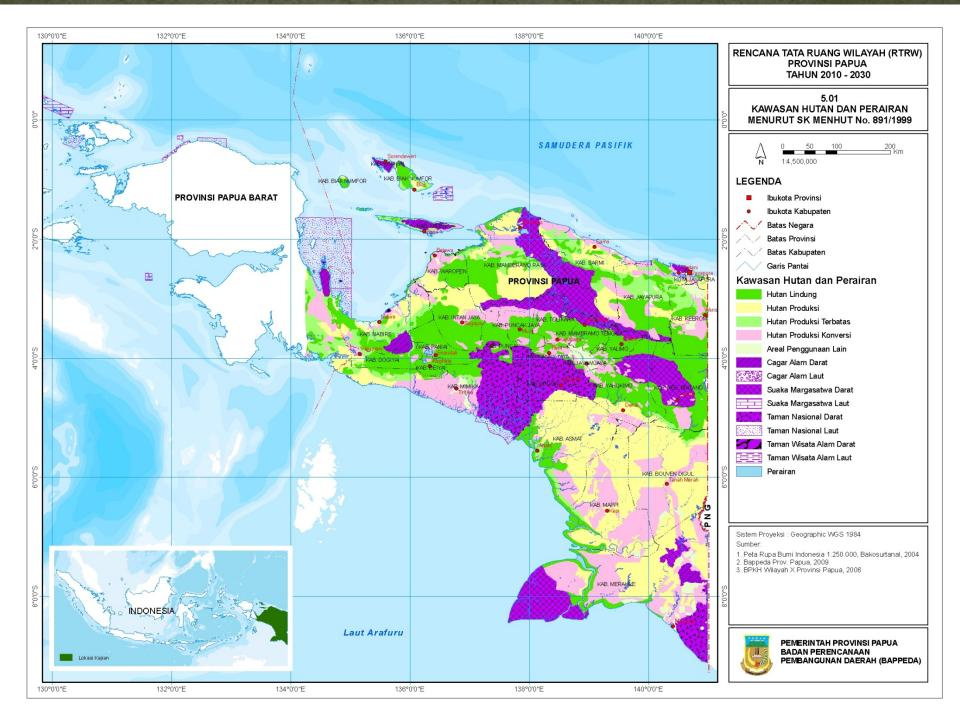
 "a modern large-scale agricultural industry based on modern science and technology, financial capital, modern organisation and management, and put to the fore a local wisdom on environmental management and cultivation techniques" (Ministry of Agriculture, 2010)

• Located at Merauke, the frontier of eastern Indonesia

 Recommended total area was originally 1.282.833 hectares; The short-term targeted area is 228.023 hectares.









"People and Government of Merauke district thank to central government for making Merauke district to be national food basket"

#### Methodological guide

Selecting a set of "diagnostic events" The policy processes by which the MIFEE was created

Conclusion on the ability of the State to conduct rule as well as the role that the State plays in facilitating and enabling land appropriation by corporate actors

# How did the ruling elites within the Indonesian State do when they rule?

the discourse of the food and energy crisis


the creation of MIFEE as "an exceptional, 'Special Agricultural Zone" The deployment of a refined concept of corporate agricultural estate

consensus and consolidation among state and corporate actors

#### **The first key event** The 2006 great rice harvest: An event to introduce the concept of 'rice estate'



Family farm/ smallholder Agriculture



Industrial-Corporate "Rice Estate" Agriculture

#### The second key event:

The inauguration of MEDCO Energy Corporation's CEO as a member of Gebze clan (Aug. 2009) - *paving the way to large-scale land dispossession* 





QuickTime™ and a TIFF (Uncompressed) decompressor are needed to see this picture. Areas of 11 million hectares in south Papua, covering Merauke, Asmat, Mappi, Boven Digoel districts, have almost never been touched by agriculture,...

*If the idle lands in Merauke were touched by* productive hands, our food security will grow stronger. Moreover, those agricultural products could be processed to become renewable energy (biofuel) for domestic need.... In short, from the solitude and "virginity" of Merauke, I could have a better understanding of the thought of Thomas L. Friedman about the contemporary world which is hot, flat, and crowded, and his insistence to a green revolution in all part of the word to sustain life on this earth. (Arifin Panigoro 2009)



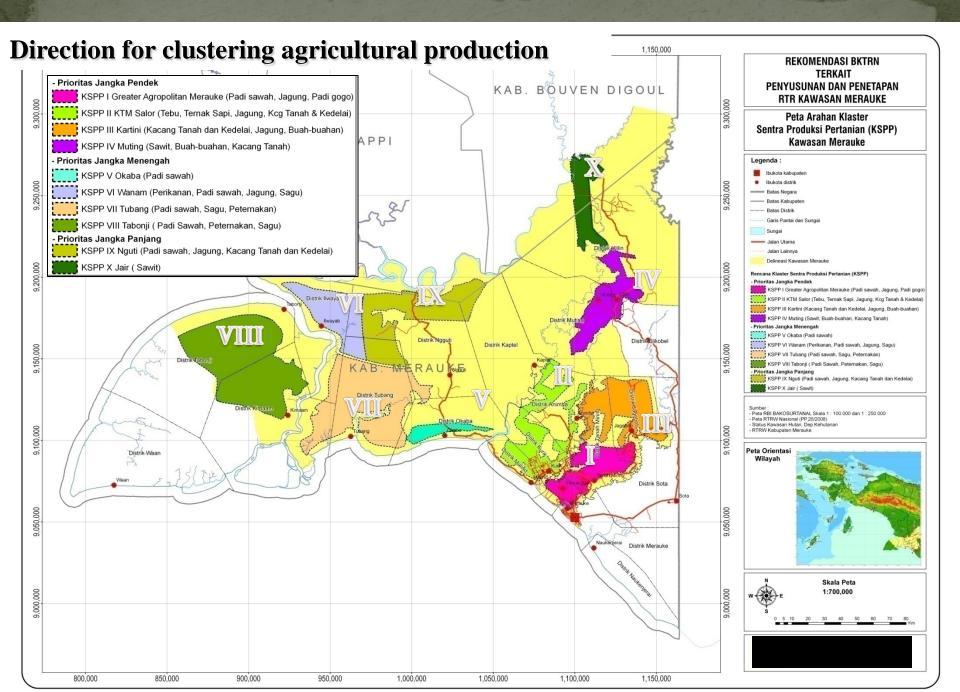


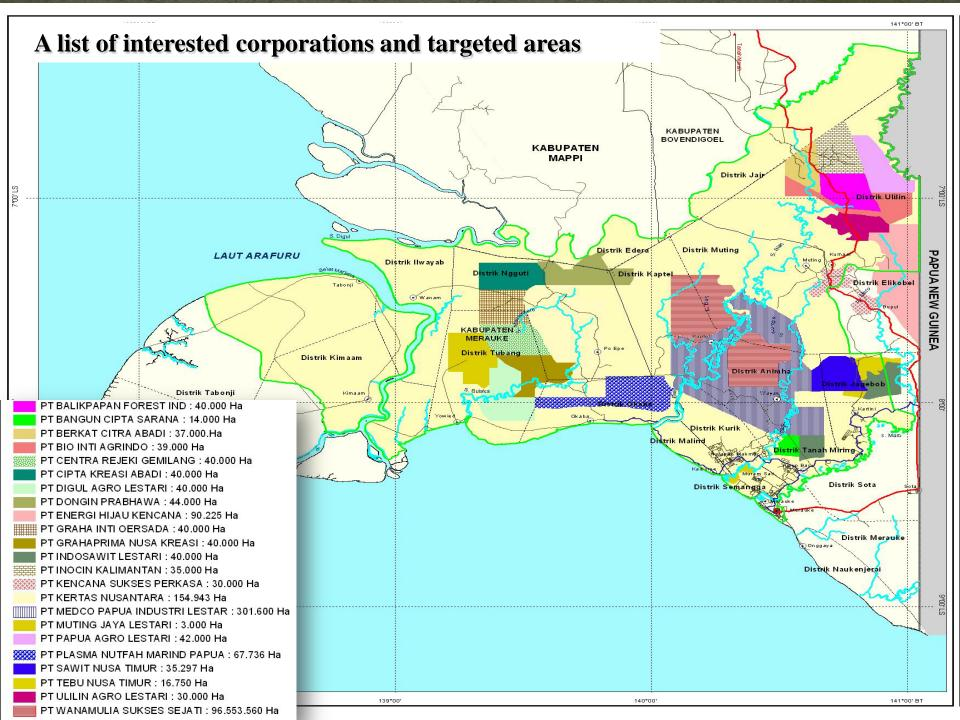
#### The third key event: The 2010 Grand Launching of MIFEE



Series of important related events: 1. Yogyakarta Presidential Meeting with Indonesian Chamber of Commerce (KADIN) 2. President Instruction no.5/2008 3. President Instruction no.1/2010 4.KADIN Feed the World Seminar & exhibition: 5.MIFEE grand design 6.National Spatial Plan Coordinating Body (BKPRN) recommendation on Merauke Spatial Plan

Turning crises into opportunity: a need for large scale farmers to grow & proposal to designate Five Special Agricultural Zone The government is to guarantee through the spatial plan: the availability of enough land for agriculture, consistent land use policy at all level, easy process to attain land and secure its utilization, and a guarantee of land rights.





# Naturalizing Land Dispossession

Land dispossession in MIFEE were designed by the ruling elites within the state by two ways:
Deploying Discourse of Food and Energy Crises, and a refined concept of industrial agriculture estate;

> The creation of Special Agricultural Zone by which various exceptions are allowed, including through "spatial planning".





# Denaturalizing land dispossession



#### "KAMI TIDAK KEKURANGAN PANGAN MAKA TIDAK MEMBUTUHKAN MEGA PROYEK MIFI Sorpatom Jayapura, 24 Novembe



Protests against MIFEE were launched by social movement organization, including AMAN, SORPATOM, KOMALI, PUSAKA, SKP MERAUKE, YASANTO.

### Conclusions:

 The whole policy processes were orchestrated by the ruling elites of the state and corporate actors, including through "spatial planning", to transfer the existing land control and ownership to selected large corporations to run industrial agriculture

 This enormous transfer of land control requires a decision and initiative from the very top hierarchy of the state power (the President himself) to ensure that land dispossession was a legitimate process.

# Final remarks

Policy processes related to land dispossession are always sites of struggle, contestation and negotiation.



The processes to design and naturalize land dispossession in MIFEE were far from complete, and have been challenged not only by (potentially) dispossessed peoples and social movement groups, but also by the a range of actors who participate directly in the policy processes. Our challenge is how to adequately grasp these struggles which are multiple, interrelated, and changed overtime.